Planning Committee Meeting 21st April 2021

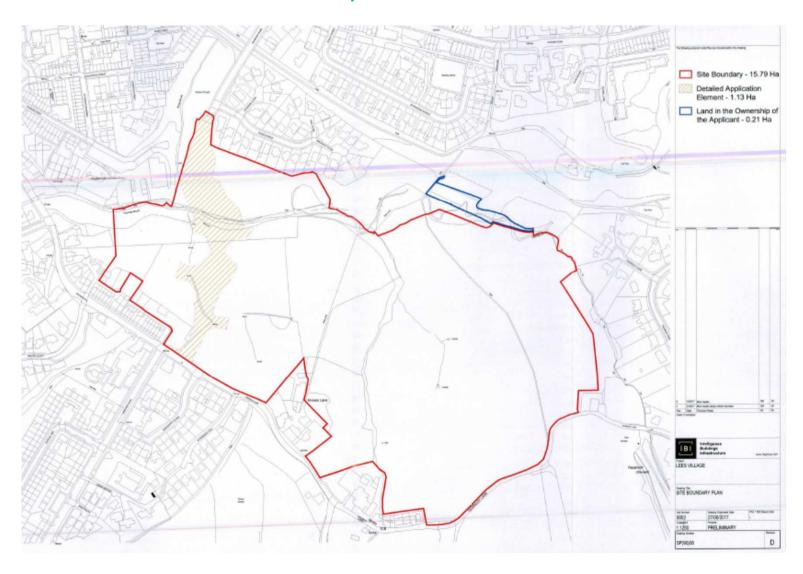
MMA/344723/20 - Hybrid Planning Application comprising of:

Variation of Conditions 8 (landscaping management) and amendments to approved plans within condition 13 (link road plans) to PA/343269/19 for up to 265 new homes (outline) and new link road between Knowls Lane and Ashbrook Road (full). Changes sought: Condition 8 to be separated into two conditions one relating to the link road and one the outline residential development. Amendments to condition 13 to provide indicative location of speed tables provided within the proposed link road and the inclusion of a separate cycleway and footway along the route of the proposed link road (no changes to alignment width or gradient of the proposed highway.

Council

Land at Knowls Lane, Oldham

Location Plan of overall development



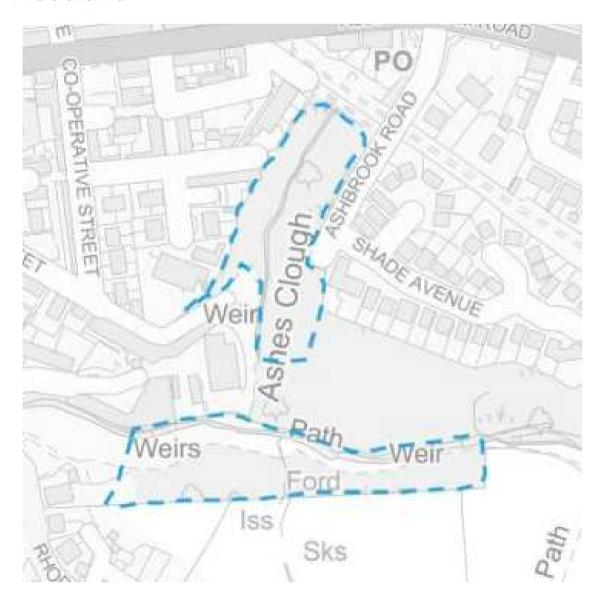
Aerial view of the site and the surrounding area



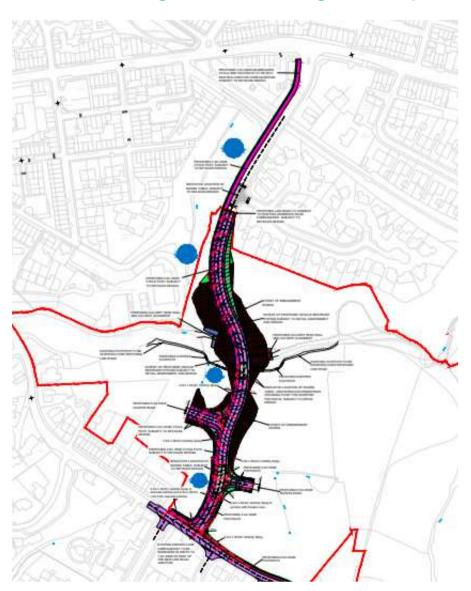
Indicative Site Plan



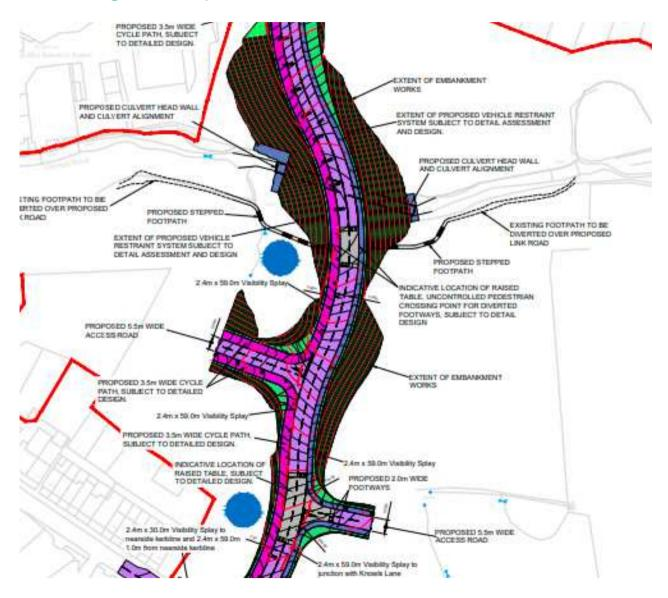
Ancient Woodland



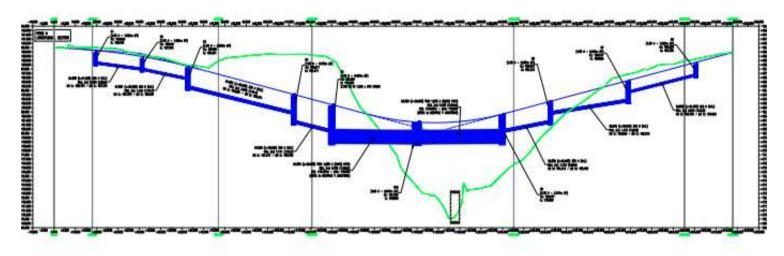
Proposed link road overall general arrangement plan

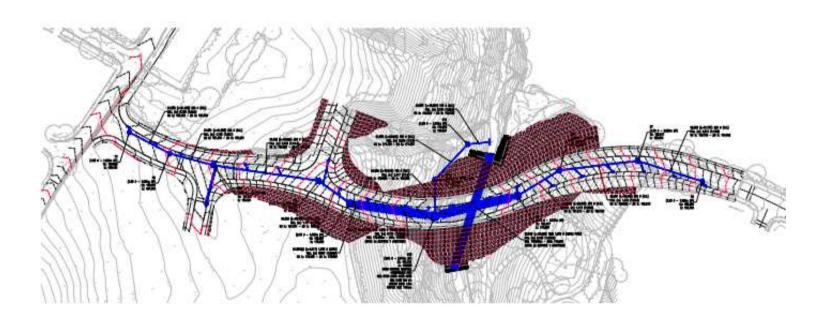


General arrangement plan - detail



Drainage and road cross-section





Site panorama



Link Road exit on to Knowls Lane



Link Road exit on to Ashbrook Road / Oldham Road



CGI of Culvert & Link Road



Public footpath, showing existing woodland



